

Abbeville, Edgefield, Greenwood, Laurens, and McCormick Counties

## HIKING BIKING Trails Guide

for Abbeville, Edgefield, Greenwood, Laurens, and McCormick counties





### South Carolina's FRESHWATER COAST™

- and the -

### PALMETTO BACKCOUNTRY

www.scfreshwatercoasttrails.com

### South Carolina's Old 96 District HIKING & BIKING TRAILS GUIDE

for Abbeville, Edgefield, Greenwood, Laurens, and McCormick counties

#### South Carolina's FRESHWATER COAST™

#### ----- and the -----PALMETTO BACKCOUNTRY

### YOU SHOULD BE HERE



#### South Carolina Just right.

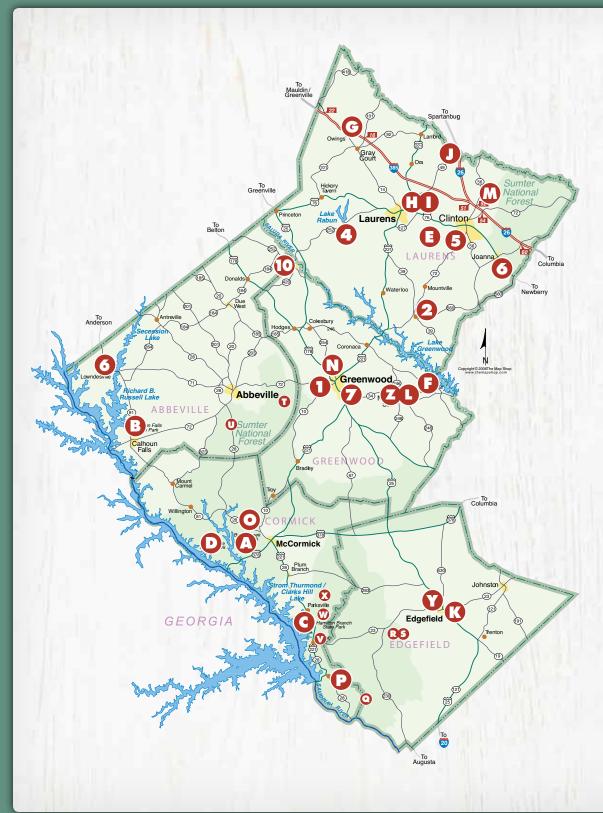
OLD 96 DISTRICT TOURISM A Part of South Carolina's Freshwater Coast<sup>™</sup> Promoting travel and tourism in Abbeville, Edgefield, Greenwood, Laurens, and McCormick Counties

800/849-9633 info@scfreshwatercoasttrails.com www.scfreshwatercoasttrails.com

All efforts have been made to ensure accuracy. The information contained in this brochure may not be an all-inclusive listing. Information was gathered and carefully compiled to ensure maximum accuracy. We do not guarantee the accuracy of all information furnished to us or the complete absence of errors or omissions. Hence, no responsibility for same can be made nor is assumed. Photography contained herein is credited to Sandra Friend, John Keatley and SCPRT. We appreciate the opportunity to showcase these exciting trails.



# FIND IT. HIKE IT. BIKE IT.



#### **TRAIL LOCATIONS**

- BAKER CREEK STATE PARK
   MOUNTAIN BIKE TRAIL
   WILD MINT TRAIL
- CALHOUN FALLS STATE PARK CEDAR BLUFF TRAIL MARINERS NATURE TRAIL
- HAMILTON BRANCH STATE PARK HAMILTON BRANCH CONNECTOR HAMILTON BRANCH PALEO TRAIL
- HICKORY KNOB RESORT STATE PARK BEAVER RUN TRAIL LAKEVIEW TRAIL TURKEY RIDGE TRAIL
- JOE R. ADAIR OUTDOOR EDUCATION CENTER
- LAKE GREENWOOD
   NATURE TRAIL
- C LAURENS COUNTY BICYCLE TRAIL
- LAURENS COUNTY PARK NATURE TRAIL
- LITTLE RIVER TRAIL
- MUSGROVE MILL STATE HISTORIC SITE BATTLEFIELD TRAIL BRITISH ENCAMPMENT TRAIL
- NATIONAL WILD TURKEY FEDERATION OUTDOOR EDUCATION CENTER
- NINETY SIX NATIONAL HISTORIC SITE CHEROKEE PATH FISHERMAN'S TRAIL GOUEDY TRAIL HISTORICAL TRAIL STAR FORT POND
- PALMETTO TRAIL
   ENOREE PASSAGE
- N ROCK CREEK

SAVANNAH VALLEY RAILROAD TRAIL

**STEVENS CREEK** P HERITAGE PRESERVE SUMTER NATIONAL FOREST  $\odot$ FORKS AREA TRAIL SYSTEM 0 HORN CREEK TRAIL 6 LICK FORK TRAIL O LONG CANE HORSE TRAIL PARSON'S MOUNTAIN 0 **RECREATION AREA** Ø **STEVENS CREEK / MODOC TRAIL** 0 TURKEY CREEK TRAIL • WINE CREEK TRAIL **TEN GOVERNORS TRAIL TOWN OF NINETY SIX TRAIL CAMBRIDGE GATEWAY CROSS HILL TOWN PARK GRACE STREET GRACE STREET PARK HERITAGE TRAIL JOANNA PARK** LAKE RABON PARK 4 **MAGNOLIA PARK** NINETY-SIX TOWN PARK 77 PRESBYTERIAN COLLEGE 6 **MULTI-USE** TOWN OF LOWNDESVILLE WEST CAMBRIDGE WEST CAMBRIDGE PARK YOUNG PARK

## FIND IT. PARK IT. PITCH IT.

### CAMPGROUNDS

A	DEERFEATHERS CAMPGROUND
B	HAWE CREEK CAMPGROUND877/444-67771505 Chamberlains Ferry Rd., McCormick, SC 29835
9	LAKE GREENWOOD MOTORCOACH RESORT 864/992-4700 463 Cane Creek Camp Rd., Cross Hill, SC 29332
D	<b>LEROY'S FERRY PRIMITIVE CAMPGROUND 864/333-1147</b> Located off SC 81 near Willington, SC.
Ð	LICK FORK LAKE CAMPGROUND
Ð	LIGHTHOUSE RV PARK & MARINA
G	MAGNOLIA RV PARK & CAMPGROUND
	MODOC CAMPGROUND
D	MOON'S LANDING AND CAMPGROUND
D	PARSON'S MOUNTAIN RECREATION AREA 803/637-5396 454 Parson's Mountain Rd., Abbeville, SC 29620
K	PLUM BRANCH YACHT CLUB
D	THE 45 LANDING



### TABLE OF CONTENTS

BAKER CREEK STATE PARK MOUNTAIN BIKE TRAIL
CALHOUN FALLS STATE PARK CEDAR BLUFF TRAIL 3 MARINERS NATURE TRAIL 4
HAMILTON BRANCH STATE PARK HAMILTON BRANCH CONNECTOR
HICKORY KNOB RESORT STATE PARK BEAVER RUN TRAIL
JOE R. ADAIR OUTDOOR EDUCATION CENTER8
LAKE GREENWOOD NATURE TRAIL8
LAURENS COUNTY BICYCLE TRAIL9
LAURENS COUNTY PARK NATURE TRAIL10
LITTLE RIVER TRAIL
MUSGROVE MILL STATE HISTORIC SITE BATTLEFIELD TRAIL 12 BRITISH ENCAMPMENT TRAIL 12
NATIONAL WILD TURKEY FEDERATION OUTDOOR EDUCATION CENTER
NINETY SIX NATIONAL HISTORIC SITE CHEROKEE PATH
PALMETTO TRAIL ENOREE PASSAGE
ROCK CREEK
SAVANNAH VALLEY RAILROAD TRAIL
STEVENS CREEK HERITAGE PRESERVE
SUMTER NATIONAL FOREST FORKS AREA TRAIL SYSTEM 20 HORN CREEK TRAIL 20 LICK FORK TRAIL 21 LONG CANE HORSE TRAIL 21 PARSON'S MOUNTAIN RECREATION AREA 21 STEVENS CREEK / MODOC TRAIL 22 TURKEY CREEK TRAIL 22
WINE CREEK TRAIL22
TEN GOVERNORS TRAIL
TOWN OF NINETY SIX TRAIL
LODGING-HOTELS & MOTELS
CAMPGROUNDS
STATE PARKS
ADDITIONAL WALKING & BIKING TRAILS28

六

walking

ICON

GUIDE

hiking

00

(mountain) biking ŀ

easy terrain



### BAKER CREEK STATE PARK

#### Mountain Bike Trail 🙆



Trail at a Glance - N O S LENGTH: Up to 10 miles of connecting loops DIFFICULTY: Moderate TRAILHEAD: 33.88034, -82.36470 SURFACE: Natural, rugged in places, tricky to follow FEES: State park entrance fee PETS PERMITTED: Yes RESTROOMS: Yes, at the park visitor center

The light reflecting off a fleck of mica or a glint of pyrite in the bed of Baker Creek might catch your attention as you pedal past on the Mountain Bike Trail. Steep and leafy, the yellowblazed trail beckons you downhill and deeper into the forested hills surrounding the creek, which makes its final splash into the placid waters of Lake Thurmond. As Baker Creek flows through the hilly landscape, it carries stories with it of days past when these hills were alive with men prospecting with picks and shovels.

#### Wild Mint Trail 🙆



Trail at a Glance - M LENGTH: 0.7 mile loop DIFFICULTY: Easy TRAILHEAD: 33.88034, -82.36470 SURFACE: Natural, rugged in places FEES: State park entrance fee PETS PERMITTED: Yes RESTROOMS: Yes, at the campground

Studded with the brilliant white blossoms of dogwood each spring, the hillsides of Baker Creek State Park stand out in their

new cloak of spring green as the leaves emerge on the forests blanketing the slopes. In its spring finery, the Wild Mint Trail at Baker Creek State Park is a delight to walk, a fine introduction to the oak-hickory forest topping these rugged hills. The views across the lake make this 0.7-mile hike worthwhile.



### CALHOUN FALLS STATE PARK

#### Cedar Bluff Trail 🕒



Trail at a Glance - LENGTH: 1.5 mile loop DIFFICULTY: Moderate TRAILHEAD: 34.10798, -82.62623 SURFACE: Natural, rugged in places FEES: State park entrance fee PETS PERMITTED: Yes RESTROOMS: Yes, at the day use area

This loop trail begins at a high point where puffy deer moss sits in clusters on a base of pine straw amid a forest of pines and cedars. It is a quiet place, the swoop of the footpath curving down into a deciduous forest where a cove of Lake Russell is visible. Humidity nourishes the rampant growth of mosses and lichens on tree trunks, and the ooze of fungi from rotting logs. Yellow buckeye tosses its blooms in the breeze.

Deer moss on the Cedar Bluff Trail




#### Mariners Nature Trail 🕒



Trail at a Glance - X X/ LENGTH: 0.25 mile linear DIFFICULTY: Moderate TRAILHEAD: 34.10042, -82.61947 (park store), 34.10798, -82.62623 (campground) SURFACE: Natural with numerous bridges and steps FEES: State park entrance fee PETS PERMITTED: Yes RESTROOMS: Yes, at the camp store and in the campground

Although the Mariners Nature Trail is a very short walk, it provides unique perspectives on Lake Russell and the forest sloping down to meet its waters. Now, the placid waters of the lake stretch nearly 27,000 acres across a once fertile valley. As the trail drops down the bluffs via a series of stairways to lake level, it affords scenic views across coves in the lake.

Small details on the forest floor





### HAMILTON BRANCH STATE PARK

#### Hamilton Branch Connector **G**



Trail at a Glance - 1/1 2/10 this LENGTH: 0.3 miles one way DIFFICULTY: Easy TRAILHEAD: 33.75128, -82.19700 SURFACE: Paved service road FEES: Park entry fee PETS PERMITTED: Yes RESTROOMS: Yes

This short section of trail is just a connector to a much longer trail, the Stevens Creek Trail, which follows Stevens Creek.

#### Hamilton Branch Paleo Trail **G**



Trail at a Glance - 1/ 2005 iiiii LENGTH: 1.5 mile loop DIFFICULTY: Easy TRAILHEAD: 33.75205, -82.21109 SURFACE: Natural FEES: Park entry fee PETS PERMITTED: Yes RESTROOMS: Yes

Enjoy the scenic view of this short hiking trail. Following the trail markers on the trees (white signs with black arrows), you will wander up and down through a thick forest of pines and hardwoods. Take a second to stop and enjoy the beautiful landscape and ravines formed over time by heavy rainfall. All through this area you may encounter a variety of birds, snakes, and other wildlife such as white tail deer, raccoon and fox squirrels. You may also be lucky enough to sight a bald eagle that nests in this area as you make your way back to the Gift Shop.



### HICKORY KNOB RESORT STATE PARK

#### Beaver Run Trail 🕑



Trail at a Glance - N GOS LENGTH: 2.5 miles DIFFICULTY: Easy TRAILHEAD: 33.87888, -82.43176 (at lodge), 33.89198, -82.42191 (at skeet range) SURFACE: Natural, optimized for mountain bikes FEES: None PETS PERMITTED: Yes RESTROOMS: At the main visitor center at the Hickory Knob Lodge

The most gentle of the park's trails, the 2.3-mile Beaver Run Trail provides an easy mountain bike ride for beginners. It's the perfect setting for a jog, an early morning run, or a meditative walk, providing an immersion in the natural history of South Carolina's Piedmont. As the trail dips down to the edge of Strom Thurmond Lake, it enters leafy stretches of floodplain forest, where red maple, sweetgum, and tupelo dominate.

#### Lakeview Trail 🕑



Trail at a Glance - 1/1 OFS LENGTH: 7.2 miles DIFFICULTY: Difficult TRAILHEAD: 33.88240, -82.41377 SURFACE: Natural, optimized for mountain bikes FEES: None PETS PERMITTED: Yes RESTROOMS: At the main visitor center at the Hickory Knob Lodge

For mountain bikers, the 6.7-mile Lakeview Trail provides a balance of technical challenges with scenery unsurpassed on

any of the region's rides. This single track roller-coaster of a trail showcases scenic views above and along the shoreline of Strom Thurmond Lake in Hickory Knob Resort State Park. The tricky pedaling on this trail is well worth the experience. From promontories on the hillsides, there are panoramas of the massive lake below.

#### Turkey Ridge Trail D



Trail at a Glance - 1/1 OFO LENGTH: 1.7 miles DIFFICULTY: Moderate TRAILHEAD: 33.88262, -82.41348 SURFACE: Natural, optimized for mountain bikes FEES: None PETS PERMITTED: Yes RESTROOMS: At the main visitor center at the Hickory Knob Lodge

The Turkey Ridge Trail at Hickory Knob State Park is a short loop, which means when cyclists stay away, hikers can play. This walk in the woods offers steep ups and downs and switchbacks as it traverses the oak-hickory forest so common in the uplands of the South Carolina Piedmont. Splashing across a couple of streams is required to complete the loop. When the trail is dry and open for cycling, it provides a moderately technical challenge.



Rain lily on the Lakeview Trail



### JOE R. ADAIR OUTDOOR EDUCATION CENTER ()



Trail at a Glance - 1/1 Orbo LENGTH: 2.4 mile network DIFFICULTY: Easy TRAILHEAD: 34.49188, -82.04340 SURFACE: Natural, boardwalk FEES: None PETS PERMITTED: Yes RESTROOMS: No

The Joe R. Adair Outdoor Education Center is a special place in Laurens County—complete with a restored 1800's log cabin, man-made waterfall and bird sanctuary, hiking trails, a Native American village, butterfly garden, a handicapped accessible garden and a state-of-the-art education building. The Adair Center is a wonderland of learning for children and adults alike.



## LAKE GREENWOOD



Trail at a Glance - X LENGTH: 0.7 mile loop DIFFICULTY: Easy TRAILHEAD: 34.19686, -81.95248 SURFACE: Natural FEES: State park entrance fee PETS PERMITTED: Yes RESTROOMS: Yes, at the campground Beneath the deep shade of oaks and hickories, this trail descends down to a cove along the lake's edge before climbing up to the crest of a peninsula that juts out into Lake Greenwood. From this vantage point, the outline of the lake is visible in three directions. Fallen pines bear testament to the ravages of the Southern pine bark beetle through the region. But nature fills in the gaps, with young trees racing to create a new canopy.



### LAURENS COUNTY BICYCLE TRAIL O



Trail at a Glance - A LENGTH: 70 mile loop DIFFICULTY: Easy TRAILHEAD: 34.679536, -82.187459 SURFACE: Paved FEES: None PETS PERMITTED: No RESTROOMS: None

The primary loop connects Fountain Inn, Owings, Gray Court, Laurens and Clinton; then returns to Fountain Inn via routes in northeastern Laurens County. Riders can begin at any point along the loop.

A cyclist enjoying the smooth ride along the paved trail





### LAURENS COUNTY PARK NATURE TRAIL ()



Trail at a Glance - **\*** LENGTH: 0.7 mile loop DIFFICULTY: Easy TRAILHEAD: 34.50199, -81.95072 SURFACE: Unpaved, partially graded FEES: None PETS PERMITTED: Yes RESTROOMS: Yes, adjoining the playground

A worn path leads to a forested hillside above the pond. Continuing down to an earthen dam and across it, the path provides a prime spot for watching turtles paddle through the waters. This trail then meanders beneath the oaks and hickories down to the boundary of the park, the burbling brook, where the crayfish huddle on the sand and gravel bottom, pondering their next meal.



Crawfish in the creek



### LITTLE RIVER TRAIL



Trail at a Glance - 🛠 🕫 👘

LENGTH: 1.1 miles linear DIFFICULTY: Easy TRAILHEAD: 34.49870, -82.00857 SURFACE: Paved, wheelchair accessible FEES: None PETS PERMITTED: Yes RESTROOMS: Yes, at Little River Park

With the Little River flowing right through the middle of this historic town—established as the county seat in 1785—Laurens had a ready-made corridor for public enjoyment. With the help of landscape designer William Moss, a linear park emerged along this tributary of the Saluda River. This trail takes a meandering route through downtown Laurens, where it is a magnet for families. Each segment of the trail provides a different perspective of the river as it winds its way south.

Open air stage and seating area along the Little River Trail





### MUSGROVE MILL STATE HISTORIC SITE

#### Battlefield Trail **0**



Trail at a Glance - X X LENGTH: 1.5 miles linear DIFFICULTY: Easy TRAILHEAD: 34.35540, -81.51256 SURFACE: Unpaved FEES: None PETS PERMITTED: Dogs on leashes less than 6 feet are allowed RESTROOMS: At the Musgrove Mill State Historic Site Visitors Center

This trail begins on the ADA boardwalk, which leads to the overlook at Horseshoe Falls. The trail leaves the overlook and goes out to the battlefield area. Along the way are interpretive waysides that explain the American Revolutionary War battle of Musgrove Mill which occurred on August 19, 1780. This trail has changes in elevation and areas that are not shaded. Closed toed shoes and water are necessary.

#### British Encampment Trail **0**



This easy, one mile loop starts in the parking lot and runs along the Enoree River much of the way. The trail has interpretive waysides that educate about the homestead of the Musgrove family, the British Encampment in the summer of 1780, 18<sup>th</sup> century transportation, and the gristmill that was located on the river.



### NATIONAL WILD TURKEY FEDERATION

#### Outdoor Education Center 🔞



Trail at a Glance - \* \* \*/ LENGTH: Loops of 0.6 miles to 2.9 miles DIFFICULTY: Easy TRAILHEAD: 33.76650, -81.90510 SURFACE: Natural on Ed's Trail, gravel roads elsewhere FEES: None for the trails. Non-members pay an admission fee for the museum PETS PERMITTED: No RESTROOMS: At the adjacent NWTF Headquarters and in the picnic pavilion

A walk along Ed's Trail, named for a longtime volunteer and former regional director of National Wild Turkey Federation, provides visitors with an understanding of the ecosystems and trees that blanket the rolling hills of this corner of South Carolina. Ed's Trail is a footpath that meanders through several habitats within sight of the gentle course of a woodland stream. There is a network of additional hiking and nature trails woven throughout the 400 acres complex. Each visit is a new trail, a new adventure.

Outside the National Wild Turkey Foundation headquarters





### NINETY SIX NATIONAL HISTORIC SITE

#### Cherokee Path 🕓



Trail at a Glance - X X LENGTH: 1.5 miles one way DIFFICULTY: Easy TRAILHEAD: 34.14555, -82.01853 SURFACE: Natural FEES: None PETS PERMITTED: Yes RESTROOMS: Yes, at the park visitor center

The Cherokee Path is a 1.5 mile trail from point to point. It was once a direct route for traders and trappers, Native Americans, and settlers to exchange merchandise between the backcountry and the Carolina coast. Today, you can hike the existing Cherokee Path at Ninety Six just as Native Americans and explorers did.

#### Fisherman's Trail



Trail at a Glance - **\*** LENGTH: 0.9 mile loop DIFFICULTY: Easy TRAILHEAD: 34.14808, -82.01848 SURFACE: Dirt FEES: None PETS PERMITTED: Yes RESTROOMS: Yes, in visitors' center

The Fisherman's Trail travels around the Star Fort Pond and provides access to the lake at several points.

#### Gouedy Trail 🕕



Trail at a Glance - X X LENGTH: 1.5 mile loop DIFFICULTY: Moderate TRAILHEAD: 34.14346, -82.01780 SURFACE: Grass, dirt FEES: None PETS PERMITTED: Yes RESTROOMS: Yes, at the park visitor center

The Gouedy Trail is a 1.5 mile loop that leads you to areas such as Robert Gouedy's trading post, James Gouedy's grave site, and Ninety Six Creek.

#### Historical Trail 🕒



Trail at a Glance - A Ministry Constraints and the second strain of the

At the Ninety Six National Historic Site, the paved Historical Trail provides station-by-station interpretation of this important crossroads in American history. This gentle pathway leads into the Star Fort, which is still intact. It connects with the paths that the Cherokee and the Redcoats once walked, and connects the dots between each of the interpretive stations that tell the full story of Ninety Six.

#### Star Fort Pond 🕒



Trail at a Glance - A Constant Strength 2015 LENGTH: 1.7 miles DIFFICULTY: Easy TRAILHEAD: 34.14612, -82.00637 SURFACE: Natural, Muddy in places FEES: No PETS PERMITTED: Yes RESTROOMS: Portable toilet at trailhead May only be seasonally available

From the shade of the forested shoreline, watch for turtles sunning on fallen logs. Songbirds flit between stands of native bamboo that line a stagnant channel in the floodplain forest. Great blue herons stalk the shallows, looking for an easy meal. Along the route, the cool shade of a picnic shelter beckons, a place to sit and ponder the passage of time and the changes brought to this landscape along the ancient Cherokee Path.



### PALMETTO TRAIL

#### Enoree Passage 🚇



Trail at a Glance - 1/1 2/20 LENGTH: 36 miles DIFFICULTY: Moderate TRAILHEAD: 34.52773, -81.72887 SURFACE: Natural FEES: None PETS PERMITTED: Yes RESTROOMS: Yes

Enoree Passage is 36 continuous Trail miles through Sumter National Forest, linking Newberry, Laurens, and Union counties. The southern trailhead is located at the end of Forest Service Road 379 (Chandler Road) off Old Whitmire Road (SR 81). This moderately easy section of the Palmetto Trail winds through pine ridges and hardwood bottomlands, and crosses two major creeks and three small lakes. This forest area is home to a variety of wildlife such as white-tailed deer, wild turkeys, and many species of songbirds.

A view of Parsons Mountain, one of many hiking and biking destinations





### ROCK CREEK 🔘



Trail at a Glance - 🛠 🟌

LENGTH: 0.9 miles one way DIFFICULTY: Easy TRAILHEAD: 34.22096, -82.16505 SURFACE: Dirt, rock FEES: None PETS PERMITTED: Yes RESTROOMS: No

This hiking trail runs through the woods along a small creek in the suburbs of Greenwood, SC. Follow the wooden posts along the row of pine trees, pass between the two posts at the end of the lawn, and descend the grassy slope.



Dwarf cinquefoils can be commonly found in the area.



### SAVANNAH VALLEY RAILROAD TRAIL O



#### Trail at a Glance - 🏌 🇭 🔊

LENGTH: 9.35 miles linear (complete) 2.5 miles of trail is on Huguenot Highway (paved) DIFFICULTY: Moderate TRAILHEAD: 33.92296, -82.34205 (Brown Trailhead); 33.92307, -82.37315 (Badwell Cemetery); 33.97102, -82.46700 (Willington)

ACCESS POINTS: 33.92231, -82.41237 (Huguenot Parkway); 33.92818, -82.42214 (SC 7); 33.97102, -82.46700 (Willington) SURFACE: Hardpacked former railroad bed most suitable for hikers and fat-tire bicycles FEES: None

PETS PERMITTED: Yes (no horses or motor vehicles) RESTROOMS: At Willington Historical Center

The Savannah Valley Railroad Trail leads visitors past historic sites along a well-graded former rail line, making this the most comfortable bicycle route in the region. The trail is deeply shaded for most of its route and easy for hikers and fat-tire cyclists to follow. The history it touches makes the experience especially enjoyable. Watch for the ancient posts and mile markers all along the trail.



### STEVENS CREEK HERITAGE PRESERVE **(**)



Trail at a Glance - \*/ LENGTH: 1.9 mile loop DIFFICULTY: Moderate TRAILHEAD: 33.68551, -82.16267 SURFACE: Natural, rugged and rocky in places FEES: None PETS PERMITTED: Yes RESTROOMS: None

On the descent from the trailhead, it's hard to envision the magic that Stevens Creek Heritage Preserve promises. But as the plunge downhill accelerates, there is a shift in the air. Literally. Cool breezes sweep down the waterways, which merge at a point where the loop begins, which is where fifteen rare and several endangered plant species call these cool sheltered spaces home. Access to the trail is possible from Hamilton Branch State Park.



Ferns dominate the growth along the streams

### SUMTER NATIONAL FOREST

#### Forks Area Trail System 📀



Trail at a Glance - 1/ 2/0 LENGTH: 37 miles in six loops DIFFICULTY: Moderate TRAILHEAD: 33.60847, -82.07963 SURFACE: Natural, rugged in places, tricky to follow FEES: None PETS PERMITTED: Yes RESTROOMS: Yes, at the park visitor center

A brisk ride down the shared trail leading to where all six trails splinter off into the woods becomes a gentle introduction to the terrain ahead, the route deeply shaded by deciduous forest. Little whoop-de-doos start right away, with a few rocks and roots for good measure. But no worries. The trail is well worn, so you can keep your eyes on what's coming up.

#### Horn Creek Trail 🛽 🔒



Trail at a Glance - 🕅 🔊 LENGTH: 5.7 miles DIFFICULTY: Moderate TRAILHEAD: 33.72630, -82.03950 (Lick Fork Lake) or 33.713906, -82.030232 (FR 634) SURFACE: Natural, optimized for mountain biking FEES: Recreation Area fee if accessed from the Lick Fork Lake trailhead PETS PERMITTED: Yes RESTROOMS: At Lick Fork Lake Recreation Area (fee)

At the top of a ridge on the Horn Creek Trail, the panorama of the Piedmont stretches out below. Its gentle folds and forests cover the footfalls of settlers long past. One of the region's most scenic mountain bike trails, the Horn Creek Trail alternates between gentle hills and steep pitches. It's worth the occasional dismount to take in the scenery of Piedmont azalea and mountain laurel that line the steep banks of Lick Fork Creek.

#### Lick Fork Trail 6



Trail at a Glance - 1/2 OF LENGTH: 1.8 mile loop DIFFICULTY: Easy TRAILHEAD: 33.72630, -82.03950 SURFACE: Natural, includes rock hopping across streams FEES: Recreation Area fee if accessed from the Lick Fork Lake trailhead PETS PERMITTED: Yes RESTROOMS: At Lick Fork Lake Recreation Area (fee)

Framed by azaleas in bloom, Lick Fork Lake sparkles with beauty. Trapped between steep hills, it's a place for families to picnic, anglers to cast a line, and Canadian geese to raise their young. Turtles find sunny spots to warm themselves. And hikers find Lick Fork Trail, a 1.8 mile loop, reminiscent of a walk at higher elevations. Along the footpath, wildflowers delight. Dwarf cinquefoil paints yellow dots across the forest floor, and rain lilies cluster along rocky ledges.

#### Long Cane Horse Trail 🚺



Trail at a Glance - 1/1 Of O LENGTH: Up to a 26.7 mile loop DIFFICULTY: Moderate TRAILHEAD: 34.09455, -82.28739 (Fell Camp), 34.170071, -82.278958 (Beulah Church Rd) SURFACE: Natural singletrack, shared with equestrians and hikers FEES: Recreation Area fee for day use parking at Fell Camp PETS PERMITTED: Yes RESTROOMS: At Fell Camp

This multi-use loop trail is a favorite for mountain bikers to tackle some distance riding in the woods. The 655-acre Long Cane Scenic Area, containing both ancient trees like the state champion shagbark hickory and a significant canebrake thicket of giant cane, forms the center around which the 26.7-mile Long Cane Horse Trail revolves. Shorter loops of 16.7 miles and 15.1 miles are possible.

Parson's Mountain Recreation Area U



Trail at a Glance - 1/ 0/00 LENGTH: 4 mile loop DIFFICULTY: Moderate TRAILHEAD: 34.09778,-82.35730 SURFACE: Natural, mostly clay FEES: Daily parking fee PETS PERMITTED: Yes RESTROOMS: At bath house and campground

Home to an 800-foot summit, Parson's Mountain Recreation Area offers a moderately difficult loop around Parson's Mountain Lake. The four-mile loop includes woods overflowing with flora such as sparkleberry, redbud, wild ginger, and dogwood. Visitors wanting a tougher hike can take a branch of the trail passing by Civil War-era gold mines on the way to the summit.

#### Stevens Creek / Modoc Trail 🕚



Trail at a Glance - 1/2 Constant of the second straight of the secon

The Modoc Trail is one of the most technical mountain bike courses in the region, thanks to the rugged terrain along a stretch of Stevens Creek and the clever trail routing that makes use of the topography. Rock-hopping awaits at each creek crossing. With its combination of beauty and tough terrain, the Modoc Trail is one of the top highlights of this region for mountain bikers. Access to the trail is possible from Hamilton Branch State Park.

#### Turkey Creek Trail 🖤



Trail at a Glance - N & S LENGTH: 7 miles linear DIFFICULTY: Moderate TRAILHEAD: 33.79402, -82.14576 (Key Bridge) SURFACE: Natural, narrow singletrack optimized for mountain biking FEES: None PETS PERMITTED: Yes RESTROOMS: None

Starting off in a deeply shaded forest on narrow singletrack that slips through lush greenery, the Turkey Creek Trail provides a great round-trip destination for mountain bikers to put on some speed. Switchbacks, roots, creekside rocks, and logs provide some technical challenges but for the most part, it's an easy, mostly flat ride. Bridges provide crossings of the tributaries that flow into Turkey Creek, including one of the longest wooden bridges in the region. Access to the trail is possible from Hamilton Branch State Park.

#### Wine Creek Trail 🖸



Trail at a Glance - 1/1 Original at a Glance - 1

Following the gentle flow of Wine Creek as it winds its way for 5.5 miles through deciduous forests and around pine plantations to feed its waters into Turkey Creek, the Wine Creek Trail provides a shady and scenic ride for mountain bikers and a beautiful walk for hikers, with very little in the way of steep climbs. Several creek crossings mean some rock-hopping. Access to the trail is possible from Hamilton Branch State Park.



### TEN GOVERNORS TRAIL 🔮



A walk or ride along the Ten Governors Trail ensures your acquaintance with all ten of Edgefield's favorite sons. It's a pleasant two-mile round-trip to walk from the start of this the trail – adjoining the memorial to Strom Thurmond – to its end in downtown Edgefield at Main Street and back again. The trail starts out as a boardwalk over Slade Lake and then becomes a paved path that curves past historic homes and gubernatorial memorials that paint a picture of public service across three centuries.

Milledge Luke Bonham Memorial on the Ten Governors Trail





### TOWN OF NINETY SIX TRAIL 0



Trail at a Glance - X X X Interview Constraints of the second state of the second stat

Trains no longer stop traffic in Ninety Six in the middle of the day. They've been rerouted elsewhere. Where once was a railroad track, is now a place for families to take a walk and for cyclists to get a little respite from a road ride. This trail is mostly an unimproved path, but hardpacked and easy to ride, leading right through the heart of downtown. Its two ends are at the ends of town, so it's a short route, with the Ninety Six Visitor Center anchoring its center.



East end of the Ninety Six Town Trail

24 - Hiking & Biking South Carolina's Freshwater Coast™

### LODGING-HOTELS & MOTELS

#### ABBEVILLE

#### EDGEFIELD

ISABELLA'S BED & BREAKFAST ......803-275-0735 601 Mims Avenue, Johnston, SC 29832, isabellasbandb.com

#### GREENWOOD

GUALITY INN         864-229-5329           719 Bypass Highway 25 North East, Greenwood, SC 29649           www.reservation-desk.com           RED ROF INN & SUITES	
919 Montague Avenue, Greenwood, SC 29646         Www.redroof.com         RELAX INN	719 Bypass Highway 25 North East, Greenwood, SC 29649
1216 Montague Avenue, Greenwood, SC 29646 LAURENS BUDGET INN SUITES. 864-682-9573 21550 US Highway 221, Laurens, SC 29360 COMFORT INN & SUITES. 864-833-1800 12865 Highway 56 North, Clinton, SC, 29325 www.choicehotels.com DAYS INN 8404 So and I-26, Clinton, SC 29325 www.daysinn.com FARMHOUSE AT BUSH RIVER 864-833-1215 3111 Highway 56 South, Clinton, SC 29325 www.bushriverfarm.com, janethen1@aol.com HAMPTON INN & SUITES 644-938-1040 201 East Corporate Center Drive, Clinton, SC 29325 hamptoninn3.hilton.com/en/hotels/south-carolina LADY AMELIA BED & BREAKFAST INN 864-938-1040 258 North Main Street, Cross Hill, SC 29332 www.ladyameliabedandbreakfastinn.com/, Ladyamelia258@gmail.com MAGNOLIA INN 864-938-1058 621 North Harper Street, Laurens, SC 29360 OLALITY INN 864-833-5558 105 Trade Street, Clinton, SC 29325 TRAVELERS INN 864-833-5558 105 Trade Street, Clinton, SC 29325 TRAVELERS INN 864-833-4400 218 SC Highway 56, Clinton, SC 29325 CARAVEL PLACE 832-855-2180 6 Caravel Circle, McCormick, SC 29835 Www.airbnb.com/rooms/16378436, caravelplace@gmail.com FANNIE KATE'S COUNTRY INN 864-852-0271 4098 Highway 378 West, McCormick, SC 29835 www.airbnb.com/rooms/16378436, caravelplace@gmail.com FANNIE KATE'S COUNTRY INN 864-852-0270 127 South Main Street, McCormick, SC 29835 wit.mccormickscchamber.org/list/member/fannie-kate-s-746 HICKORY KNOB STATE RESORT PARK 800-491-1764 1391 Resort Drive, McCormick, SC 29835 wit.mccormickscchamber.org/list/member/fannie-kate-s-746 HICKORY KNOB STATE RESORT PARK 800-491-1764 1391 Resort Drive, McCormick, SC 29835 www.savannahlakes.com	919 Montague Avenue, Greenwood, SC 29646
BUDGET INN864-682-957321550 US Highway 221, Laurens, SC 29360664-833-180012865 Highway 56 North, Clinton, SC, 29325864-833-6600Junction Highway 56 and I-26, Clinton, SC 293259000Junction Highway 56 and I-26, Clinton, SC 29325864-833-12153111 Highway 56 South, Clinton, SC 29325864-833-12153111 Highway 56 South, Clinton, SC 29325864-938-1040201 East Corporate Center Drive, Clinton, SC 29325864-938-1040201 East Corporate Center Drive, Clinton, SC 29325864-938-1040201 Sat Corporate Center Drive, Clinton, SC 29325864-938-1040205 North Main Street, Cross Hill, SC 29332864-938-3040258 North Main Street, Cross Hill, SC 29332864-938-3040258 North Harper Street, Laurens, SC 29360864-938-5558021 North Harper Street, Laurens, SC 29360864-833-555805 Trade Street, Clinton, SC 29325864-833-4400218 SC Highway 56, Clinton, SC 29325864-833-4400218 SC Highway 378 West, McCormick, SC 29835832-865-21806 Caravel Circle, McCormick, SC 29835832-865-21806 Caravel Circle, McCormick, SC 29835832-865-21807 South Main Street, McCormick, SC 29835800-491-17647 South Main Street, McCormick, SC 29835800-491-1764159 Resort Drive, McCormick, SC 29835800-491-1764159 Resort Drive, McCormick, SC 29835800-491-1764150 Country Club Drive, McCormick, SC 29835800-491-1764150 Country Club Drive, McCormick, SC 29835800-491-1764	
21550 US Highway 221, Laurens, SC 29360         COMFORT INN & SUITES.       .864-833-1800         12865 Highway 56 North, Clinton, SC, 29325         www.choicehotels.com         DAYS INN       .864-833-6600         Junction Highway 56 and I-26, Clinton, SC 29325         www.daysinn.com         FARMHOUSE AT BUSH RIVER       .864-833-1215         3111 Highway 56 South, Clinton, SC 29325       .864-933-1040         201 East Corporate Center Drive, Clinton, SC 29325       .864-938-1040         201 East Corporate Center Drive, Clinton, SC 29325       .864-938-1040         201 East Corporate Center Drive, Clinton, SC 29325       .864-938-1040         201 East Corporate Center Drive, Clinton, SC 29325       .864-938-3040         258 North Main Street, Cross Hill, SC 29332       .864-984-0558         21 North Harper Street, Laurens, SC 29360	LAURENS
12865 Highway 56 North, Clinton, SC, 29325 www.choicehotels.com DAYS INN	BUDGET INN
Junction Highway 56 and I-26, Clinton, SC 29325 www.daysinn.com FARMHOUSE AT BUSH RIVER	12865 Highway 56 North, Clinton, SC, 29325
Junction Highway 56 and I-26, Clinton, SC 29325 www.daysinn.com FARMHOUSE AT BUSH RIVER	DAYS INN
3111 Highway 56 South, Clinton, SC 29325         www.bushriverfarm.com, janethen1@aol.com         HAMPTON INN & SUITES       864-938-1040         201 East Corporate Center Drive, Clinton, SC 29325         hamptonin3.hilton.com/en/hotels/south-carolina         LADY AMELIA BED & BREAKFAST INN       864-998-3040         258 North Main Street, Cross Hill, SC 29332       www.ladyameliabedandbreakfastinn.com/, Ladyamelia258@gmail.com         MAGNOLIA INN       864-984-0558         621 North Harper Street, Laurens, SC 29360       864-833-5558         QUALITY INN       864-833-5558         105 Trade Street, Clinton, SC 29325       864-833-4400         1218 SC Highway 56, Clinton, SC 29325       864-833-4400         MCCORMICK       844-852-2971         4098 Highway 378 West, McCormick, SC 29835       832- 865-2180         6 Caravel Circle, McCormick, SC 29835       832- 865-2180         6 Caravel Circle, McCormick, SC 29835       864-852-0210         127 South Main Street, McCormick, SC 29835       864-852-0210         127 South Main Street, McCormick, SC 29835       800-491-1764         1591 Resort Drive, McCormick, SC 29835       800-491-1764         1591 Resort Drive, McCormick, SC 29835       864-391-4116         000 Country Club Drive, McCormick, SC 29835       864-391-4116         000 Country Club	Junction Highway 56 and I-26, Clinton, SC 29325
201 East Corporate Center Drive, Clinton, SC 29325 hamptoninn3.hilton.com/en/hotels/south-carolina LADY AMELIA BED & BREAKFAST INN	3111 Highway 56 South, Clinton, SC 29325
258 North Main Street, Cross Hill, SC 29332 www.ladyameliabedandbreakfastinn.com/, Ladyamelia258@gmail.com MAGNOLIA INN	201 East Corporate Center Drive, Clinton, SC 29325
MAGNOLIA INN       864-984-0558         621 North Harper Street, Laurens, SC 29360       864-833-5558         QUALITY INN       864-833-5558         105 Trade Street, Clinton, SC 29325       864-833-4400         TRAVELERS INN       864-833-4400         12118 SC Highway 56, Clinton, SC 29325       864-833-4400         MCCORMICK       864-852-2971         4098 Highway 378 West, McCormick, SC 29835       832- 865-2180         6 Caravel Circle, McCormick, SC 29835       832- 865-2180         6 Caravel Circle, McCormick, SC 29835       864-852-0210         127 South Main Street, McCormick, SC 29835       864-852-0210         127 South Main Street, McCormick, SC 29835       800-491-1764         1591 Resort Drive, McCormick, SC 29835       800-491-1764         1591 Resort Drive, McCormick, SC 29835       864-391-4116         300 Country Club Drive, McCormick, SC 29835       864-391-4116         300 Country Club Drive, McCormick, SC 29835       864-391-4116	258 North Main Street, Cross Hill, SC 29332
621 North Harper Street, Laurens, SC 29360          QUALITY INN	
105 Trade Street, Clinton, SC 29325         TRAVELERS INN	621 North Harper Street, Laurens, SC 29360
12118 SC Highway 56, Clinton, SC 29325 MCCORMICK BAR-MEL INN	
BAR-MEL INN.       864-852-2971         4098 Highway 378 West, McCormick, SC 29835         CARAVEL PLACE       832- 865-2180         6 Caravel Circle, McCormick, SC 29835         www.airbnb.com/rooms/16378436, caravelplace@gmail.com         FANNIE KATE'S COUNTRY INN.       864-852-0210         127 South Main Street, McCormick, SC 29835         visit.mccormickscchamber.org/list/member/fannie-kate-s-746         HICKORY KNOB STATE RESORT PARK.       800-491-1764         1591 Resort Drive, McCormick, SC 29835         southcarolinaparks.com/hickory-knob         SAVANNAH LAKES VILLAGE       864-391-4116         300 Country Club Drive, McCormick, SC 29835         www.savannahlakes.com	
4098 Highway 378 West, McCormick, SC 29835 CARAVEL PLACE	MCCORMICK
CARAVEL PLACE	
6 Caravel Circle, McCormick, SC 29835 www.airbnb.com/rooms/16378436, caravelplace@gmail.com FANNIE KATE'S COUNTRY INN	
127 South Main Street, McCormick, SC 29835 visit.mccormickscchamber.org/list/member/fannie-kate-s-746 <b>HICKORY KNOB STATE RESORT PARK800-491-1764</b> 1591 Resort Drive, McCormick, SC 29835 southcarolinaparks.com/hickory-knob <b>SAVANNAH LAKES VILLAGE</b>	6 Caravel Circle, McCormick, SC 29835
127 South Main Street, McCormick, SC 29835 visit.mccormickscchamber.org/list/member/fannie-kate-s-746 <b>HICKORY KNOB STATE RESORT PARK800-491-1764</b> 1591 Resort Drive, McCormick, SC 29835 southcarolinaparks.com/hickory-knob <b>SAVANNAH LAKES VILLAGE</b>	FANNIE KATE'S COUNTRY INN 864-852-0210
1591 Resort Drive, McCormick, SC 29835 southcarolinaparks.com/hickory-knob SAVANNAH LAKES VILLAGE	127 South Main Street, McCormick, SC 29835
300 Country Club Drive, McCormick, SC 29835 www.savannahlakes.com	1591 Resort Drive, McCormick, SC 29835
CAMPGROUNDS	300 Country Club Drive, McCormick, SC 29835
	CAMPGROUNDS

#### ABBEVILLE

#### **EDGEFIELD**

#### LAURENS

LAKE GREENWOOD MOTORCOACH RESORT	
LIGHTHOUSE RV PARK & MARINA	)
MAGNOLIA RV PARK & CAMPGROUND	1
MOON'S LANDING RV PARK & MARINA	2
THE 45 LANDING	7
MCCORMICK	
DEERFEATHER'S CAMPGROUND	1
SC-283, Plum Branch, SC 29845 <b>HAWE CREEK CAMPGOUND</b>	L
SC-283, Plum Branch, SC 29845 HAWE CREEK CAMPGOUND	7
SC-283, Plum Branch, SC 29845 HAWE CREEK CAMPGOUND	1
SC-283, Plum Branch, SC 29845 HAWE CREEK CAMPGOUND	1

#### ABBEVILLE

#### GREENWOOD

#### LAURENS

#### MCCORMICK

While the information contained in this brochure is periodically updated, no guarantee is given that the information provided is correct, and/or up-to-date. This is not an all-inclusive listing of lodging.

#### MAKE YOUR RESERVATION AT A STATE PARK 1-866/345-PARK (7275)

### ADDITIONAL WALKING & BIKING Trails

### CAMBRIDGE GATEWAY



Trail at a Glance - \* \* \* LENGTH: 0.8 miles one way DIFFICULTY: Easy TRAILHEAD: 34.19525, -82.18142 SURFACE: Gravel dust FEES: None PETS PERMITTED: Yes RESTROOMS: No

The Cambridge Gateway Trail is designed for use by pedestrians and bicycles. The trail meanders past oak trees and through a bower of crape myrtles.

### CROSS HILL TOWN PARK (2)



Trail at a Glance - **\*** LENGTH: 0.4 mile loop DIFFICULTY: Easy TRAILHEAD: 34.31006, -81.98544 SURFACE: Paved, Bridge FEES: None PETS PERMITTED: Yes RESTROOMS: No

Town of Cross Hill offers a paved walking path the is looped on both ends with a bridge connected the loops. There are also benches along the way for users to take a break and enjoy the scenery on a nice day.

### **GRACE STREET 0**



This short 1/8 mile long trail was built on a former railroad track. It runs from the intersection of Reynolds Street and Grace Street to East Cambridge Ave. between backyards of houses and businesses. It is a convenient connector between town and Lander University for nearby residents and students. Another entrance to the trail is at Blake Street.

### GRACE STREET PARK **0**



Trail at a Glance - K LENGTH: 0.4 miles loop DIFFICULTY: Easy TRAILHEAD: 34.21119, -82.16758 SURFACE: Rock dust FEES: None PETS PERMITTED: Yes RESTROOMS: Yes

Designed for the people of Greenwood and visitors from everywhere, the park is unique in its history, diversity of landscape and variety of activities offered.

### HERITAGE TRAIL 0



Trail at a Glance - 🛠 🕫 👘

LENGTH: 2.7 miles DIFFICULTY: Easy TRAILHEAD: 34.17122, -82.16024 SURFACE: Paved FEES: None PETS PERMITTED: Yes RESTROOMS: No

This 2.7-mile paved walking/biking trail begins in downtown Greenwood on Main Street and ends near Florida Avenue. The trail winds through beautiful shaded areas and parts of the medical community.

### JOANNA PARK 3



Trail at a Glance - A minimum composition of the second se

Enjoy this easy path around the park with your family or fur friend. The parks also offers a playground, ball field, basketball court and picnic shelter.

### LAKE RABON PARK



Trail at a Glance - The trip LENGTH: 2.5 mile round trip DIFFICULTY: Easy TRAILHEAD: 34.47802, -82.14662 SURFACE: Paved, Boardwalk, Dirt FEES: None PETS PERMITTED: Yes RESTROOMS: Yes

This gentle trail is perfect for a family walk! Lake Rabon Park has plenty of outdoor recreation activities in addition to walking. The park provides a boat ramp, fishing, pier, playground and picnic shelters.

### MAGNOLIA PARK 0



Trail at a Glance - A Ministry Comparison of the second se

Emma Gaskins Magnolia Park is a lovely and shaded community park that offers a playground area, picnic shelter, restrooms and a short walking path. The kids can play outside while you take a nice stroll and everyone can enjoy lunch at this scenic park.

### NINETY SIX TOWN PARK **2**



Trail at a Glance - 🖍 🗰 LENGTH: 0.4 miles DIFFICULTY: Easy

TRAILHEAD: 34.17349, -82.01962 SURFACE: Paved FEES: None PETS PERMITTED: Yes RESTROOMS: Yes

The Town of Ninety Six has a paved walking-only loop trail through a neighborhood park, as well as a playground and picnic area. This makes the town park great for a noontime stroll.

### PRESBYTERIAN COLLEGE MULTI USE 6



Trail at a Glance - X O LENGTH: 1 mile loop DIFFICULTY: Easy TRAILHEAD: 34.46206, -81.87001 SURFACE: Dirt, Gravel FEES: None PETS PERMITTED: Yes RESTROOMS: No

This multi-purpose path, located in Clinton, is on the beautiful campus of Presbyterian College (PC). The trail is about a mile in length and can be used by visitors and students/faculty for biking, jogging or simply taking a leisurely stroll and enjoying the fresh air.

## TOWN OF LOWNDESVILLE



Trail at a Glance - K ON LENGTH: 0.5 mile loop DIFFICULTY: Easy TRAILHEAD: 34.20923, -82.64888 SURFACE: Natural FEES: None PETS PERMITTED: Yes RESTROOMS: No The Town of Lowndesville offers residents and visitors alike a wonderful walking trail that loops around a baseball field and a natural area, in a figure eight.

### WEST CAMBRIDGE 🖸



This 11-acre park offers an open-air pavilion, picnic shelters, benches, playground, public restrooms and a walking/biking trail. West Cambridge trail is part of West Cambridge Park.

### WEST CAMBRIDGE PARK 🥑



Trail at a Glance - A Ministry Constraints and the second state of the second state of

If you want a shorter walk, try this family friendly 1 mile loop. This trail runs through an abandoned railroad switching yard.

### YOUNG PARK <sup>(3)</sup>



Trail at a Glance - K MA LENGTH: 0.7 mile loop DIFFICULTY: Easy TRAILHEAD: 34.39377, -82.25242 SURFACE: Paved FEES: None PETS PERMITTED: Yes RESTROOMS: Yes

This walking path is part of Young Park in Ware Shoals. Watch baseball, soccer games or little ones on the playground as you leisurely stroll the 0.7 mile loop.








The palmetto tree used in South Carolina's state logo is a tribute to the palmetto logs that were used to build Ft. Moultrie on Sullivan's Island during the Revolutionary War. It's said to have withstood bombardment from British warships extremely well. Palmetto is a soft wood and absorbed the blows from the cannon balls.

OLD 96 DISTRICT TOURISM A Part of South Carolina's Freshwater Coast<sup>™</sup> Promoting travel and tourism in Abbeville, Edgefield, Greenwood, Laurens, and McCormick Counties

800/849-9633 info@scfreshwatercoasttrails.com www.scfreshwatercoasttrails.com





### 4 MILLION STAR ACCOMMODATIONS.

Ever wonder what life was like before the cell phone? Where a remote was a location far away from it all and a tweet was something you heard from a bird. Old 96 is off the beaten path and we're proud of it. Affordable accommodations? You bet. Scenic? You got it. We're home to South Carolina's Freshwater Coast – a series of pristine lakes that stretch for over 60 miles. We welcome visits from outdoorsy people like you.



www.scfreshwatercoasttrails.com 800.849.9633



OUT OF THE ORDINARY.

SPRING 2018 - 3500